

India Meteorological Department (Ministry of Earth Sciences)

BULLETIN NO. 29: (ARB/01/2021)

TIME OF ISSUE: 0145 HOURS IST DATED: 18.05.2021

FROM: INDIA METEOROLOGICAL DEPARTMENT (FAX NO. 24643965/24699216/24623220)

TO: CONTROL ROOM, NDM, MINISTRY OF HOME AFFAIRS (FAX.NO. 23092398/23093750)

CONTROL ROOM NDMA (FAX.NO. 26701729)

CABINET SECRETARIAT (FAX.NO.23012284, 23018638)

PS TO HON'BLE MINISTER FOR S & T AND EARTH SCIENCES (FAX NO.23316745)

SECRETARY, MOES (FAX NO. 24629777)

H.Q. (INTEGRATED DEFENCE STAFF AND CDS) (FAX NO. 23005137/23005147)

DIRECTOR GENERAL, DOORDARSHAN (23385843)

DIRECTOR GENERAL, AIR (23421101, 23421105, 23421219)

PIB MOES (FAX NO. 23389042)

UNI (FAX NO. 23355841)

D.G. NATIONAL DISASTER RESPONSE FORCE (NDRF) (FAX NO. 26105912, 2436 3260)

DIRECTOR, PUNCTUALITY, INDIAN RAILWAYS (FAX NO. 23388503)

CHIEF SECRETARY, GOA (FAX NO. 0832-2415201)

CHIEF SECRETARY, MAHARASHTRA (FAX NO. 022- 22028594)

CHIEF SECRETARY, GUJARAT (FAX NO. 079-23250305)

CHIEF SECRETARY, DAMAN & DIU (FAX NO. 0260-2230775)

CHIEF SECRETARY, DADRA & NAGAR HAVELI (FAX NO. 0260-2645466)

CHIEF SECRETARY, RAJASTHAN (FAX NO. 0141-2227114)

Subject: Extremely Severe Cyclonic Storm "Tauktae" (pronounced as Tau'Te) crossed Saurashtra coast: <u>Cyclone Warning for Gujarat & Diu coasts & post landfall outlook for Gujarat & Rajasthan (Red message)</u>

The Extremely Severe Cyclonic Storm "Tauktae" (pronounced as Tau'Te) over northeast Arabian Sea moved north-northwestwards with a speed of about 15 kmph, during past 06 hours and crossed Saurashtra coast close to about 20 km northeast of Diu near latitude 20.8°N and longitude 71.1°E during 2000-2300 hrs IST of 17th May with wind speed of 160-170 kmph gusting to 190 kmph. It weakened into a Very Severe Cyclonic Storm and now lay centred at 2330 hours IST of 17th May, 2021 over Saurashtra near latitude 20.9°N and longitude 71.1°E, about 30 km north-northeast of Diu and 280 km south-southwest of Ahmedabad.

It is very likely to move north-northeastwards and weaken gradually into a severe cyclonic storm by today, the 18th May morning.

Forecast track and intensity are given in the following table:

Date/Time(IST)	Position (Lat. ⁰N/ long. ⁰E)	Maximum sustained surface wind speed	Category of cyclonic disturbance
	(Lat. N/ long. E)	(Kmph)	disturbance
17.05.21/2330	20.9/71.1	150-160 gusting to 175	Very Severe Cyclonic Storm
18.05.21/0530	21.6/71.2	110-120 gusting to 130	Severe Cyclonic Storm
18.05.21/1130	22.5/71.5	70-80 gusting to 90	Cyclonic Storm
18.05.21/1730	23.4/71.8	65-75 gusting to 85	Cyclonic Storm
18.05.21/2330	24.3/72.2	50-60 gusting to 70	Deep Depression
19.05.21/1130	25.1/72.6	35-45 gusting to 55	Depression

Warnings:

(i) Rainfall:

- Konkan & adjoining Madhya Maharashtra: Light to moderate rainfall at most places with heavy to very heavy falls at isolated places over Konkan on 18th May.
- Gujarat: Light to moderate rainfall at most places with heavy to very heavy falls at a few places and extremely heavy falls at isolated places very likely over Gujarat region and heavy to very heavy falls & extremely heavy falls at isolated places very likely over Saurashtra on 18th May.
- Rajasthan: Light to moderate rainfall at many places with heavy to very heavy falls & extremely heavy falls at isolated places very likely over south Rajasthan on 18th & heavy to very heavy falls at isolated places over Rajasthan on 19th May.

(ii) Wind warning

(II) WIIIU Wai

- Gale wind speed reaching 150-160 kmph gusting to 175 kmph is likely to prevail over northeast & adjoining eastcentral Arabian sea during next 3 hours. It is likely to reduce gradually from the morning of 18th, become 70-80 kmph gusting to 90 kmph.
- Gale winds speed reaching 60-70 kmph gusting to 80 kmph is likely to prevail along & off north Maharashtra coast during next 06 hours and gradually decrease thereafter.
- Gale winds speed reaching 150-160 kmph gusting to 175 kmph likely to prevail along & off Gujarat coast (Amreli, Bhavnagar) Junagarh, Gir Somnath and 120-140 kmph gusting to 165 kmph over Bharuch, Anand, south Ahmedabad, Botad, 90-100 kmph gusting to 120 kmph over Devbhoomi Dwarka, Jamnagar, Porbandar, Rajkot, Morbi, Kheda districts of Gujarat till 18th early hours, gradually decreasing thereafter. Gale winds speed reaching 80-90 kmph gusting to 100 kmph likely to prevail along & off Dadra, Nagar Haveli, Daman, Valsad, Navsari, Surat, Surendranagar, districts till 18th early hours and gradually decrease thereafter.
- Squally wind speed reaching 45-55 kmph gusting to 65 kmph is likely to prevail over south Rajasthan from the noon of 18th till 19th early morning.

(iii) Sea condition

- Sea conditions will be Phenomenal over eastcentral and adjoining northeast Arabian Sea till
 18th morning and improve gradually thereafter.
- Sea conditions will be High to very High along & off Maharashtra coast during next 12 hours and improve thereafter.
- It is very likely to be High along & off south Gujarat, Daman, Diu, Dadra & Nagar Haveli coasts during next 6 hours becoming Phenomenal till 18th morning. It will improve gradually thereafter.

(iv) Storm surge warning

Tidal wave above astronomical tide is likely to inundate coastal areas during next 03 hours, as per details below:

About 3 - 4 meter (m) over Anand & Amreli, Gir Somnath, Diu, Bhavnagar, 2-3 m over Bharuch, southern parts of Ahmedabad, 1-2 m over Surat, Navsari, Valsad, and 0.5–1 m over the remaining coastal districts of Gujarat during next 03 hours.(Details given in Annexure-I).

(v) Fishermen Warning

- Total suspension of fishing operations over eastcentral Arabian Sea, northeast Arabian Sea and along & off Gujarat, Daman, Diu, Dadra & Nagar Haveli coasts till the Noon of 18th May.
- The fishermen are advised not to venture into eastcentral Arabian Sea along & off Maharashtra - Goa coasts and into northeast Arabian Sea along & off Gujarat, Daman, Diu, Dadra & Nagar Haveli coast till the noon of 18th May.
- Those who are out at Sea over north Arabian Sea are advised to return to the coast.

(vi) (A) Damage Expected over Diu, Amreli Junagarh, Gir Somnath Botad & Bhavnagar and coastal areas of Ahmedabad:

- > Total destruction of thatched houses/ extensive damage to kutcha houses. Some damage to pucca houses. Potential threat from flying objects.
- > Bending/uprooting of power and communication poles.
- Major damage to Kutcha and Pucca roads. Flooding of escape routes. Minor disruption of railways, overhead power lines and signaling systems.
- Widespread damage to salt pans & standing crops. Blowing down of bushy trees.
- Small boats, country crafts may get detached from moorings.
- Visibility severely affected.

(B) Damage Expected over Devbhoomi Dwarka, Porbandar, Kutch, Jamnagar, Rajkot & Morbi, Valsad, Surat, Vadodara, Bharuch, Navsari, Anand, Kheda and interior parts of Ahmedabad districts of Gujarat, Daman, Dadra & Nagar Haveli:

- Major damage to thatched houses/ huts. Roof tops may blow off. Unattached metal sheets may fly.
- Minor damage to power and communication lines.
- Major damage to Kutcha and some damage to Pucca roads. Flooding of escape routes.
- ➤ Breaking of tree branches, uprooting of large avenue trees. Moderate damage to banana and papaya trees. Large dead limbs blown from trees.
- Major damage to coastal crops.
- Damage to embankments/ salt pans.

(vii) Action Suggested:

- Mobilise evacuation in vulnerable areas.
- Total suspension of fishing operations.
- Judicious regulation of rail and road traffic.
- People in affected areas to remain indoors.
- Movement in motor boats and small ships unsafe.

(viii) Post Landfall Outlook for interior districts of Gujarat (Districts apart from those mentioned under warning above) and over the southern districts of Rajasthan:

After the landfall the system is very likely to re-curve north-northeastwards, across Gujarat and weaken gradually. It is likely to maintain the intensity of Cyclonic Storm till the evening of 18th May and thereafter it will weaken gradually into a Depression over south Rajasthan. Under its influence, light to moderate rainfall at most places with heavy to very heavy rainfall at a few places very likely over interior districts of Gujarat on 17th and continue till 18th afternoon and over south Rajasthan on 18th May. Squally winds are likely to prevail over south Rajasthan in association with the presence of the remnant system as a Depression over the region.

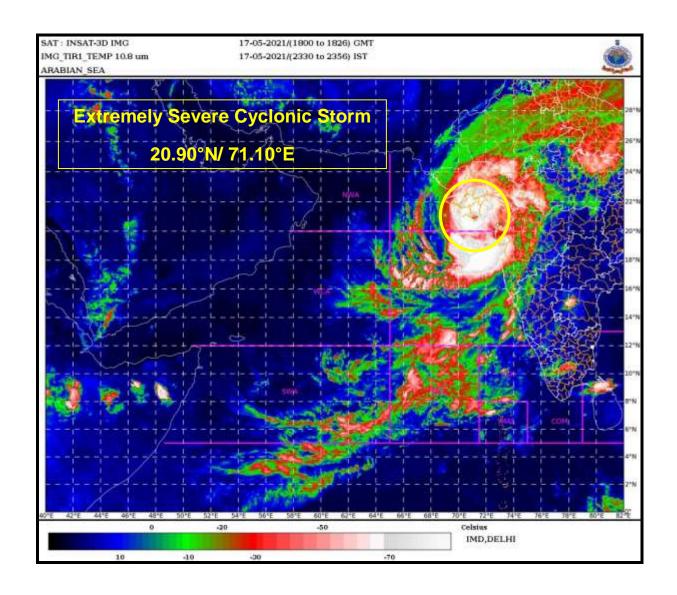
Damage expected over interior districts of Gujarat (Districts apart from those mentioned under warning) and over southern districts of Rajasthan on 18th May 2021.

(i) Minor damage to power and communication lines. (ii) Major damage to Kutcha and some damage to Pucca roads. (iii) Breaking of tree branches, uprooting of small trees. (iv) Damage to banana and papaya trees. (v) People in affected areas to remain indoors.

The next bulletin will be issued at 0530 hrs IST of 18th May, 2021.

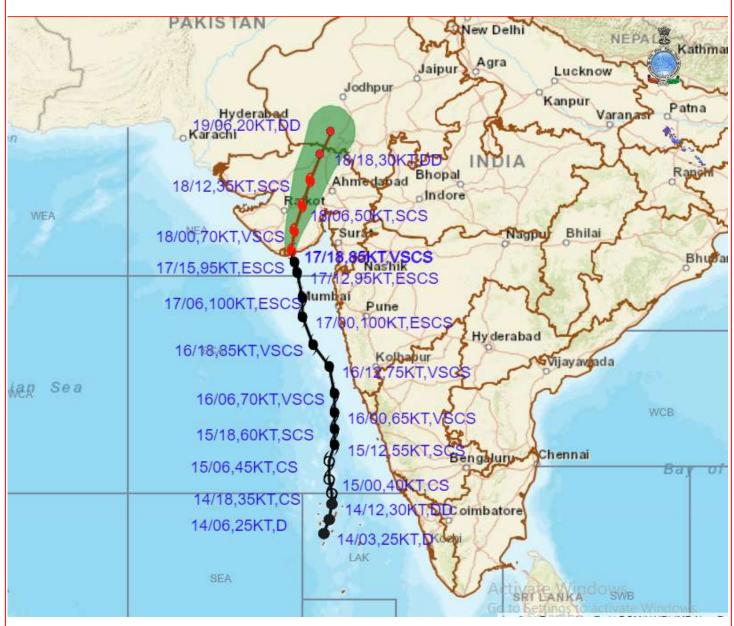
(D R Pattanaik) Scientist-F, RSMC, New Delhi

Copy to: MC Jaipur /ACWC Mumbai /CWC Ahmedabad.





OBSERVED AND FORECAST TRACK ALONGWITH CONE OF UNCERTAINTY OF VERY SEVERE CYCLONIC STORM "TAUKTAE" OVER SAURASHTRA BASED ON 1800 UTC OF 17TH MAY, 2021



DATE/TIME IN UTC IST=UTC + 0530

L: LOW PRESSURE AREA

WML: WELL MARKED LOW PRESSURE AREA

D: DEPRESSION (17-27 KT)


DD: DEEP DEPRESSION (28-33 KT) CS: CYCLONIC STORM (34-47 KT)

SCS: SEVERE CYCLONIC STORM (48-63KT)

VSCS: VERY SEVERE CYCLONIC STORM (64-89 KT)

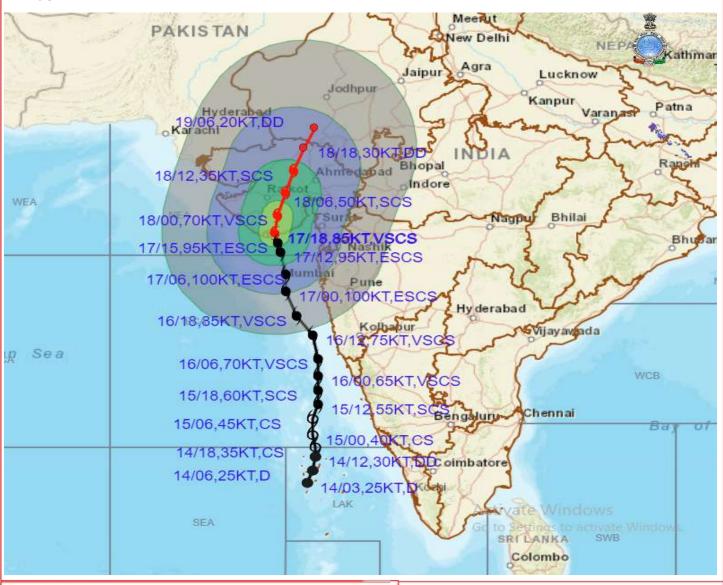
ESCS: EXTREMELY SEVERE CYCLONIC STORM (90-119 KT)

Sucs: SUPER CYCLONIC STORM (2 120 KT)





OBSERVED AND FORECAST TRACK ALONGWITH CONE OF UNCERTAINTY OF VERY SEVERE CYCLONIC STORM "TAUKTAE" OVER SAURASHTRA BASED ON 1800 UTC OF 17TH MAY, 2021



DATE/TIME IN UTC IST=UTC + 0530

L: LOW PRESSURE AREA

WML: WELL MARKED LOW PRESSURE AREA

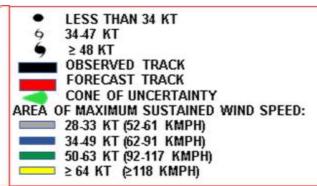
D: DEPRESSION (17-27 KT)

DD: DEEP DEPRESSION (28-33 KT) CS: CYCLONIC STORM (34-47 KT)

SCS: SEVERE CYCLONIC STORM (48-63KT)

VSCS: VERY SEVERE CYCLONIC STORM (64-89 KT) ESCS: EXTREMELY SEVERE CYCLONIC STORM (90-119 KT)

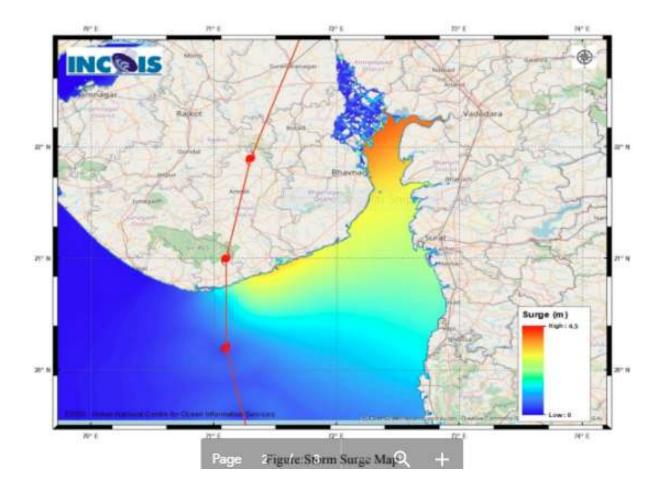
Sucs: SUPER CYCLONIC STORM (2 120 KT)



IMPACT OVER THE SEA

MSW (knot/kmph) Impact

Action



STORM SURGE GUIDANCE FROM INCOIS BASED ON 0530 HRS IST OBSERVATIONS

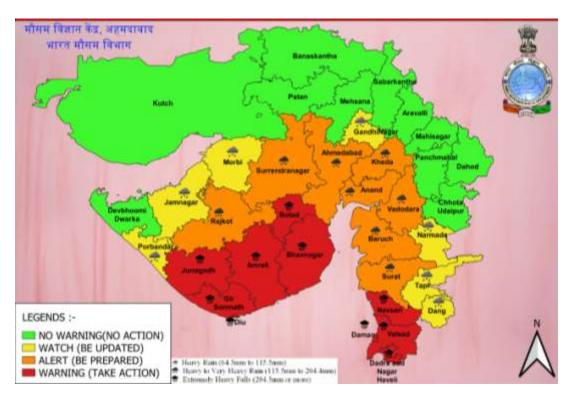
STORM SURGE HEIGHT INFORMATION:



* The below listed surge heights are over and above ast

MANDAL/TALUK	DISTRICT	STATE / UNION TERRITORY	NEAREST PLACE OF HABITATION	STORM SURGE (m)	EXPECTED INUNDATION EXTENT (km)
Khambhat	Anand	Gujarat	Mitli	3.0-4.5	Upto 9.15
Bhavnagar	Bhavnagar	Gujarat	Narbad	3.0-4.2	Upto 2.90
Rajula	Amreli	Gujarat	Patva	2.1-3.8	Upto 1.08
Mundra	Bhavnagar	Gujarat	Vadgam	3.5-3.7	Upto 1.36
Jafarabad	Amreli	Gujarat	Rohisa	1.9-3.5	Upto 0.23
Vagra	Bharuch	Gujarat	Harmagar	1.8-3.4	Upto 0.88
Mahuva	Bhavnagar	Gujarat	Gadhada	1.6-3.3	Upto 0.31
Talaja	Bhavnagar	Gujarat	Talaja	1.6-3.2	Upto 0.39
Bharuch	Bharuch	Gujarat	Kasva	1.9-3	Upto 0.19
Hansot Mahal	Bharuch	Gujarat	Kantiyajal	1.7-3	Upto 4.41
Olpad	Surat.	Gujarat	Vansva	2.1-2.7	Upto 1.16
Una	Junagadh	Gujarat	Una	0.8-2.7	Upto 0.56
Hazira	Surat	Gujarat	Hajira Ina (ina)	1.8-2.6	Upto 1.33
Chorasi	Surat	Gujarat	Bhimpor	0.8-2.5	Upto 2.31
Navsari	Navsari	Gujarat	Borsi	1.5-2.4	Upto 0.64
Gandevi.	Navsari	Gujarat	Mendhar	1.9-2.1	Upto 1.26
Valsad	Valsad	Gujarat	Malvan	1.6-2.1	Upto 0.51
Daman	Daman	Daman and Diu	Daman	1.4-1.8	Upto 0.12
Umargam	Valsad	Gujarat	Umargam	1.6-1.7	Upto 0.21
Dahanu	Palghar	Maharashtra	Narpad	0.7-1.5	Upto 1.05
Palghar	Palghar	Maharashtra	Akkarpatti	0.5-1.2	Upto 0.75
Diu	Diu	Daman and Diu	Diu	0.9-1.1	Upto 0.32
Vasai	Palghar	Maharashtra	Jalsar	0.6-1.1	Upto 1.13
Wada	Thane	Maharashtra	Juchandra	1.1-1.1	Upto 0.21
Borsad	Anand	Gujarat	Tithor	1.4-1.5	Upto 0.52
Alibag	Raigath	Maharashtra	Ranjankhar Davali	0.3-0.9	Upto 1.90
Bombay	Mumbai City	Maharashtra	Greater Bombay	0.7-0.9	Nil
Kodinar	Gir Somnath	Gujarat	Chhara	0.4-0.8	Upto 0.32
Panvel	Raigarh	Maharashtra	Gavhan	0.7-0.8	Upto 0.72
Uran	Raigath	Maharashtra	Jasai	0.7-0.8	Upto 2.40
Murud	Raigarh	Maharashtra	Borli	0.5-0.7	Upto 0.21
Dapoli	Ratnagiri	Maharashtra	Tadachakond	0.4-0.5	Upto 0.11
Mandangarh	Ratnagiri	Maharashtra	Danda	0.4-0.5	Nil

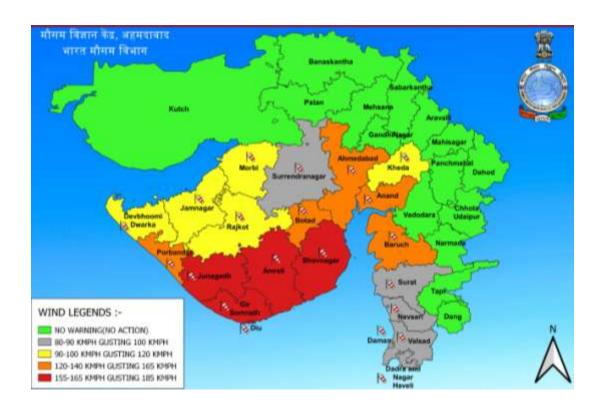
HEAVY RAINFALL WARNING FOR GUJARAT STATE TILL 0830 HOURS IST OF 18TH MAY



HEAVY RAINFALL WARNING FOR GUJARAT STATE FROM 0830 HOURS IST OF 18 $^{\text{TH}}$ TO 0830 HOURS IST OF 19 $^{\text{TH}}$ MAY



WIND WARNING FOR GUJARAT STATE FROM 17TH NIGHT TO 18TH MAY NOON.



STORM SURGE HEIGHT INFORMATION;

* The below listed surge heights are over and above astronomical tide.

MANDAL/TALUK	DISTRICT	STATE / UNION TERRITORY	NEAREST PLACE OF HABITATION	STORM SURGE (m)	EXPECTED INUNDATION EXTENT (km)
Khumbhat	Anand	Gujarat	Mith	2.5-4.0	Upto 4.70
Bhavnagar	Bhavnagar	Gujarat	Narbad	1.5-3.6	Upto 2.67
Jambusar	Bharoch	Gujarat	Tithor	1.0-3.6	Upto 2.61
Rajula	Amreli	Gujarat	Patva	1.8-3.6	Upto 0.88
Jafarabad	Amreli	Gujarat	Rohisa	1.9-3.5	Upto 0.23
Mahuva	Bhavnagar	Cojurat	Gadhada	1.8-3.1	Upto 0.27
Mundra	Bhavnagar	Gujarat	Vadgam	3.1-3.1	Upto 1.28
Vagra	Bharuch	Gujarat	Harimagar	1.5-3.0	Lipto 0.84
Talaja	Bhavnagar	Gujarat	Talaja	1.3-2.9	Upto 0.39
Bharuch	Bharuch	Gujarat	Kasya	1.7-2.8	Upto 0.19
Hanset Mahal	Bharoch	Gojarat.	Kantiyajal	1.6-2.8	Upto 3.74
Olpad	Surut	Gujarat	Vansva	1.9-2.5	Upto 0.79
Una	Junagadh	Gujarat	Una	0.8-2.4	Upto 0.56
Hazira	Surat	Gujarat	Hajira Ina (ina)	1.5-2.3	Upto 1.03
Chorani	Surat	Gujanit	Bhimpor	0.5-2.1	Upto L85
Navsari	Navsari	Gojanat.	Boni	1.2-2.1	Upto 0.54
Gandevi	Navsari	Gujarat	Mendhar	1.4-1.8	Upto 1.26
Valsad	Valsad	Gujarat	Malyan	1.3-1.7	Upto 0.32
Duman	Damon	Daman and Diu	Daman	1.0-1.4	Upto 0.12
Umargam	Valsad	Gujanit	Umargam	1.3-1.4	Upto 0.20
Dahane	Palghar	Maharashtra	Narpad	0.4-1.2	Upto 1.05
Greater Bombay	Mumbai Suburbun	Maharashtra	Greater Bombay	0.3-1.1	Upto 1.69
Alibag	Raigath	Maharashtra	Ranjankhar Davali	0.3-1.0	Upto 1.90
Dis	Disc	Dansan and Diu	Diw	0.7-1.0	Upto 0.33
Palghar	Palghar	Maharashtra	Akkarpatti	0.4-1.0	Upto 0.54
Vasai	Palghar	Maharashtra	Jalser	0.8-1.0	Upto 1.11
Panyel	Reigarh	Maharushtru	Gavhan	0.8-0.9	Upto 0.72
Uran	Raigarh	Maharashtra	Jasai	0.8-0.9	Lipto 2.40
Wada	Thane	Maharashtra	Juchandra	0.3-0.9	Upto 0.21
Kodinar	Gir Somnath	Gujarat	Chhara	0.3-0.7	Upto 0.32